

MARC BOARD MARCH 25, 2025

WHAT IS A METROPOLITAN TRANSPORTATION PLAN (MTP)?

- Required planning document for our metro. Update required every 5 years
- Sets vision, establishes goals and identifies regionally significant projects
- Guides how regional transportation system will be developed for next 25 years



Major streets and highways



Public transportation

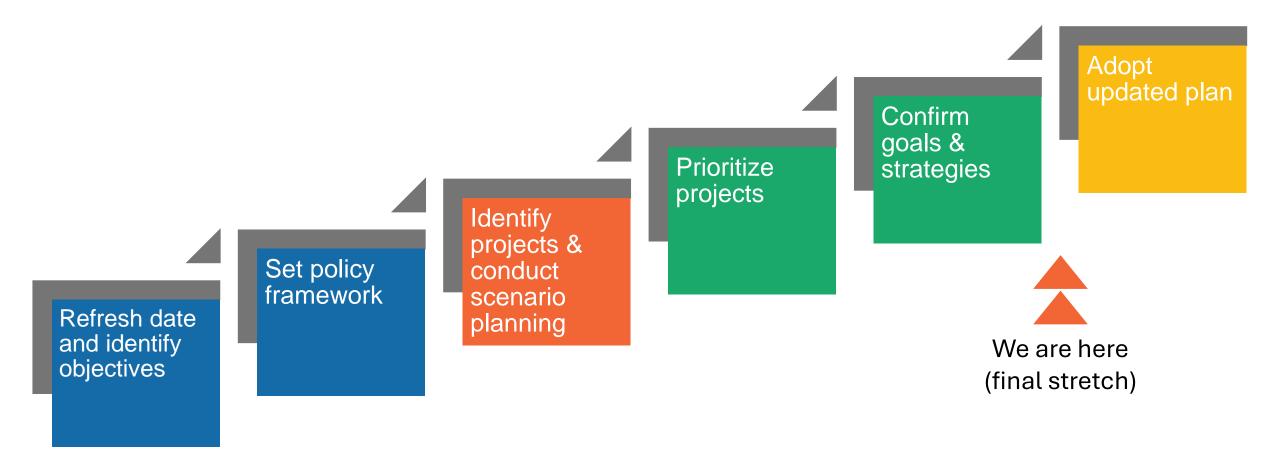


Bike & pedestrian accessibility



Freight transportation

UPDATE TIMELINE



Kick-off

Public Engagement & Outreach



KEY FINDINGS

SCENARIO PLANNING

WE TESTED FOUR LAND USE DEVELOPMENT SCENARIOS TO SEE THE FUTURE:

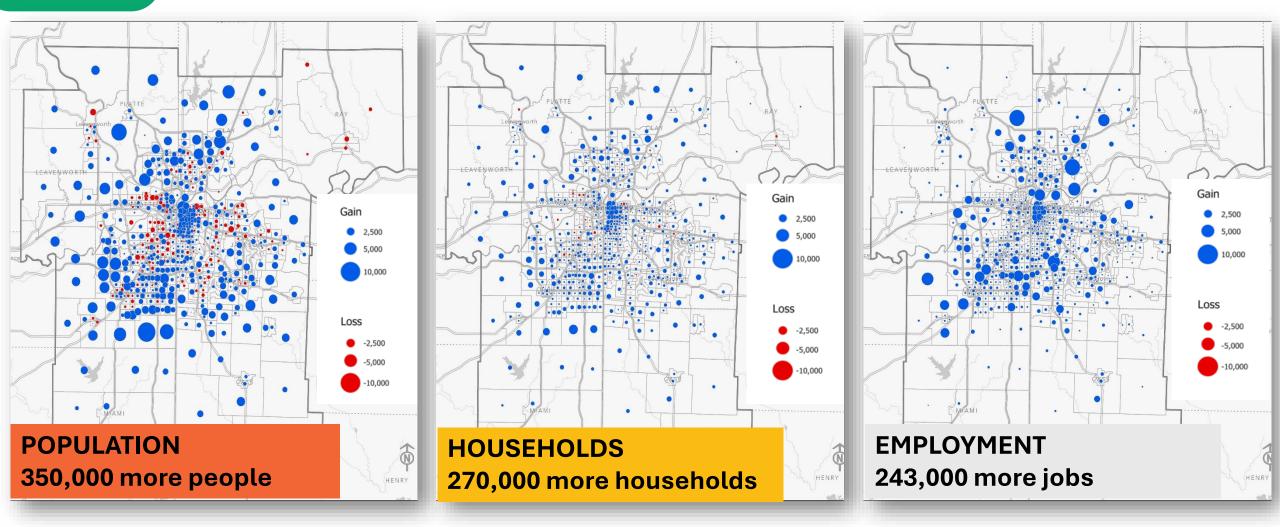
 Higher/lower than anticipated population growth rates vs. more compact/dispersed land use



WHAT WE LEARNED:

 In slow growth and high growth futures, best investment and growth strategy = focused growth with heavy multimodal investments

LAND USE FORECAST



Our rate of growth is slowing down. Our region is also becoming older and significantly more diverse. Households will also shrink in size.

FINANCIAL CAPACITY ANALYSIS

FORECAST

- Re-evaluate transportation funding through 2050
- Based on past and recent investment levels projected forward

OUTCOMES

- Funding sufficient for highway/roadway management, operations and limited expansion for economic development and congestion relief.
- No revenue forecasted for new transit projects or services as temporary COVID-19 federal funding ends

ENGAGEMENT & OUTREACH

MOST REGIONAL RESIDENTS...



Strongly support:



Healthy environment = clear air and water



Keeping roads and bridges in good condition



Increased safety on all types of transportation modes



Affordable housing as a major need







 Support regional or county-level investments in public transportation to expand transit options across the region



Electric vehicles met with mixed support



PERFORMANCE-BASED PLANNING



Safety measures biggest immediate concern

Infrastructure condition measures trending positively (interstate system) but stalling or trending negatively (noninterstate)

System performance measures all on track to beat 2023 targets. We have a highly reliable roadway network with low congestion

Transportation choices reflect that most transportation system users rely on single-occupant vehicles and access to our transit system remains low

Environment & public health measures remain generally steady, but not making any progress



PLAN ELEMENTS

UPDATED POLICY FRAMEWORK







GOAL — HOUSING

STRATEGY — DIGITAL CONNECTIVITY and HOUSING COORDINATION

LANGUAGE UPDATES

FEDERAL POLICY LANDSCAPE

FEDERAL POLICY LANDSCAPE HAS SHIFTED

- Various executive orders and USDOT orders add additional scrutiny to:
 - Climate work
 - Diversity, equity and environmental justice considerations
 - Electric-vehicle related programs and strategies, among other areas
- 1994 Environmental Justice revoked

STAFF IS REVIEWING PLAN FOR CLARITY AND TO RESPOND APPROPRIATELY.

PROJECTS

59 agencies

526 projects (\$25.1b)

240

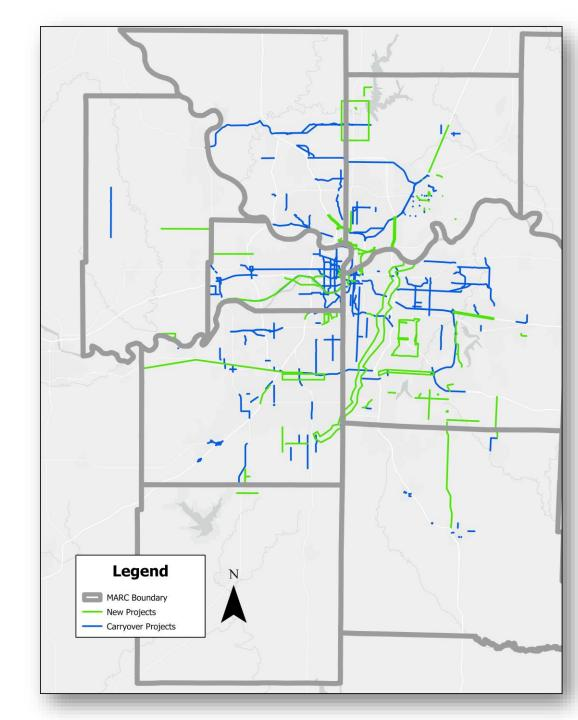
financially constrained projects

- 144 existing transportation system rehab (\$5.2b)
- 96 system expansion or new facilities (\$5.4b)

286


illustrative projects (\$14.5b)


Project categories: Kansas state system, Kansas local system, Missouri state system, Missouri local system and transit projects

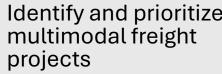


RECOMMENDED WORK (POST ADOPTION)









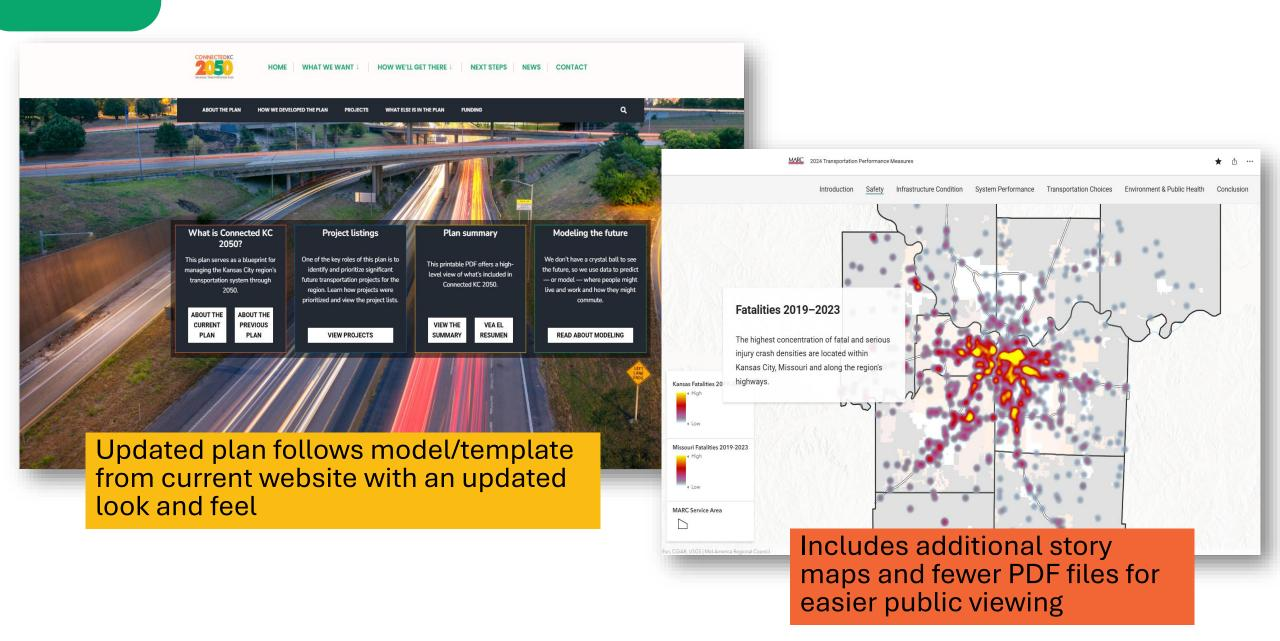


review





PLAN WEBSITE



WHAT'S NEXT?









Complete draft plan write up (1Q ~ 2Q 2025) Release draft plan for public review and comment (April 2025)

Final round of public engagement (May 2025)

Approval by TTPC and MARC Board of Directors (June 2025)

